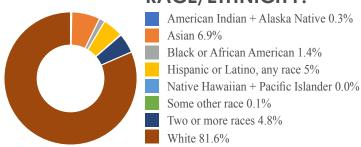
PEOPLE

RACE/ETHNICITY:



LANGUAGES: For translation & interpretation

22Total Languages
Spoken

DON can help identify recommended languages

WHAT WE'RE HEARING

Housing/Homelessness

- · Housing Affordability and Livability Agenda
- Homelessness
- Comprehensive plan neighborhood plan updates

Transportation

- · Parking
- · Pedestrian Safety

Public Safety

- Car prowls, auto theft
- · Police response times

Parks/Open Space

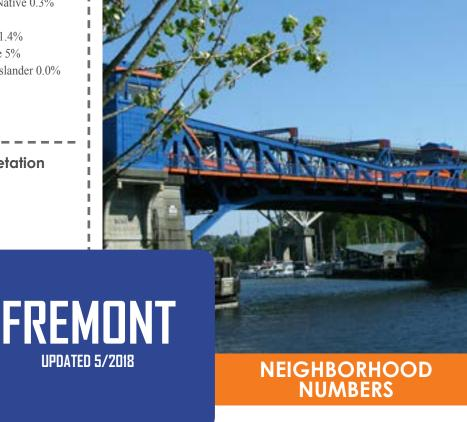
• Additional open space

Small Business/Economic Development

• Retaining diverse businesses

Othe

• Sewer infrastructure & ship canal water quality project



Fremont Citywide

			,
Renter households	%	62.5	53
People under 18 years of age	%	10.3	15
People age 65 and over	%	5.9	11
Persons of color	%	18.4	33
Language other than English spoken at home	%	11.6	22
High school or higher	%	98.9	93
Bachelor's degree or higher	%	75.5	57
Median household income	\$	73,414	65, 277
Unemployed	%	4.9	7
Population below poverty level		8.2	14
Source: 2009-2013 American Community Survey			

LEARN MORE

Local Blogs + News

- fremontuniverse.com
- <u>fremont.com</u>
- fremocentrist.com
- Ethnic Media: seattle.gov/iandraffairs/EMP

Didn't capture it?

Contact the Department of Neighborhoods at NeighborhoodSnapshot@seattle.gov or call 206.615.0856

More Resources

For a document with live web links, visit http://www.seattle.gov/neighborhoods/neighborhoods/neighborhoods-and-districts

Seattle Neighborhoods

SPACES TO GATHER

- B.F. Day Elementary
- Fremont Branch Library
- Fremont Abbey Arts
- Lake Washington Rowing Center
- Nalanda West
- Nectar Lounge
- · Stone Way Café
- West of Lenin
- Windows Art Gallery Workshop Space

NEIGHBORHOOD/COMMUNITY GROUPS

Neighborhood / Community Based Organizations

- Fremont Arts Council
- Fremont, Aurora Wallingford Neighbors (FAWN)
- · Fremont Neighborhood Council
- Fremont P-Patch
- · Friends of Fremont Peak Park
- Hazel Heights P-Patch
- Lake Union Liveaboard Association
- Northwest District Council
- · Trolls Knoll P-Patch

Business

- Fremont Chamber of Commerce
- · Fremont Sunday Market

Transportation / Environment

• Fremont Greenways

Public Safety

- North Precinct Advisory Council
- Emergency Hubs & Block Watches

PLANS / REPORTS / RESOURCES

Citywide Past Plans / Reports / Resources

- Growth and Livability
- · Legacy Business Study
- Commercial Affordability
- The Creation, Activation & Preservation of Cultural Space Report
- 2017 Parks and Open Space Plan
- Parks Community Center Strategic Plan
- Pedestrian Master Plan
- Freight Master Plan
- Bike Master Plan
- Transit Master Plan
- · Housing Affordability & Livability Agenda
- Seattle's Comprehensive Plan
- Outside Citywide
- Encouraging Backyard Cottages

Current Outreach Efforts

PLANNING PROJECTS ASKING FOR INPUT

Housing/Homelessness/Land Use

- Housing Affordability & Livability Agenda
- Comprehensive Plan Amendments
- Accessory Dwelling Units EIS

Transportation/Roads

• North 34th St Mobility Improvements

PROJECTS UNDER CONSTRUCTION

Transportation/Roads

• Northlake Way Retaining Wall Safety Project

Environment/ Sustainability/ Environment

• Ship Canal Water Quality

GET IN TOUCH

Department of Neighborhoods

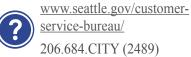
Office: 206.615.0856 NeighborhoodSnapshot@seattle.gov www.seattle.gov/neighborhoods



Mayor's Office

206.684.4000 www.seattle.gov/mayor

Customer Service Bureau



Council Member Rob Johnson, District 4

<u>rob.johnson@seattle.gov</u> // 206.684.8808 <u>seattle.gov/council/johnson</u>

Council Member Mike O'Brien, District 6

<u>mike.obrien@seattle.gov</u> // 206.684.8800 seattle.gov/council/obrien